Corporation of the Town of Georgina

SUBJECT: Extension of Existing Roads or Upgrading Unassumed Roads	AUTHORITY: Municipal Act					
DEPARTMENT: Engineering and Public Works	PAGES:	REV	DAY 19 09	MONTH 01 03	YEAR 99 04	
APPROVED BY: Director of Engineering and Public Works		CONTACT POSITION FOR INFO: Director of Engineering and Public Works				

Policy No: RD 16

Policy Statement:

That unopened portions of existing Town-owned road allowances may be opened and assumed and unassumed roads may be upgraded and assumed upon the following conditions:

- 1. The property owner seeking the road extension or improvement shall have the extension designed by a professional engineer experienced in road building at the owner's cost, for approval by the Town Engineer.
- 2. The owner shall hire a qualified contractor to perform the road building operation at its costs and the owner's engineer shall be responsible to ensure that the work is constructed in accordance with the engineer's design.
- 3. The road extension or upgrade will be designed in accordance with the Town's design standards for urban, suburban or rural roads as determined by the Town Engineer.
- In cases where the lot to be serviced by the road extension or upgrade is not the last lot on the road allowance, the road shall be extended from the point where the road currently terminates as an assumed road to and across the entire frontage of the lot to be serviced.
- 5. If the lot to be serviced is the last lot on the road allowance then the owner shall provide property for a turning circle and construct a turning circle in accordance with town standards at a location approved by the Town.
- Upon completion of the road by the owner and proof that all costs have been paid and there are no liens, the Town will assume the road extension or upgrade.

Report No. DS-2024-0042 Attachment 5 Page 1 of 5

POLICY NO: RD 16 PAGE: 1 of 2

Corporation of the Town of Georgina

Policy No: RD 16

7. Standards for road extensions shall be:

Urban road

Drawing R-1

Suburban roads

Drawing R-2 with asphalt pavement

Rural roads

Drawing R-2 without asphalt pavement

Turning circles

Drawing R-3

If the owner is of the opinion that other landowners benefit from the road 8. extension or upgrade, it is the owner's sole responsibility to try and obtain reimbursement from the other benefiting landowners

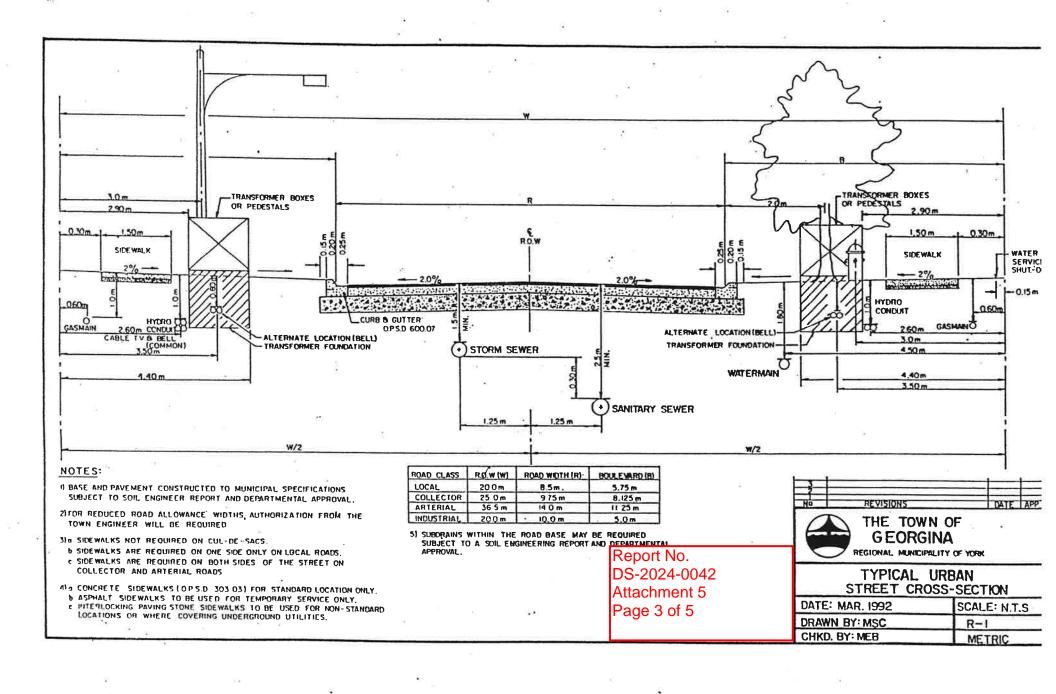
Background:

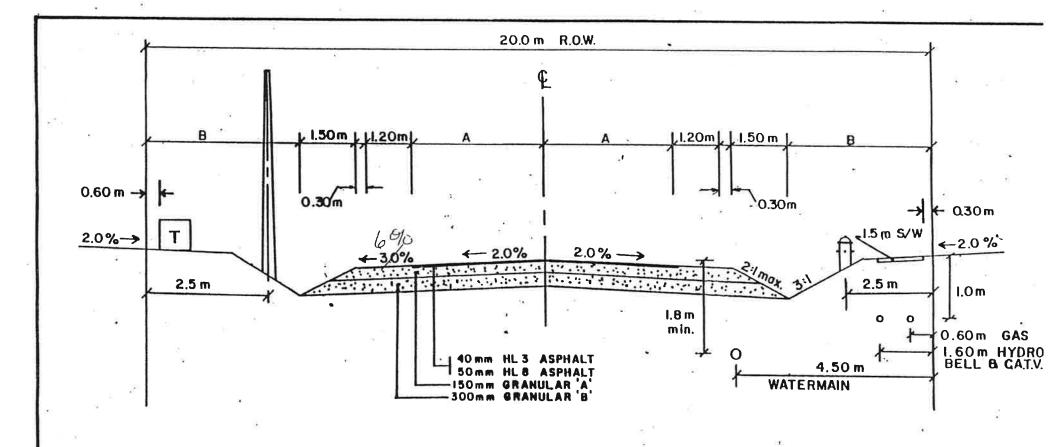
There are may situations across the municipality where roads have not been opened or built to current minimum standards and owners of lots abutting the unopened or unassumed sections wish to develop their properties.

The Town does not extend these roads at the expense of the general taxpayer since the owners of these lots generally have paid much less than what the property would be worth if there was an opened, assumed road servicing the property. It is not the responsibility of the general taxpayer to provide such a financial benefit to the owners or the lots on unopened or unassumed road allowances just at the general taxpayer does not fund servicing of new subdivisions.

> Report No. DS-2024-0042 Attachment 5 Page 2 of 5

PAGE: 2 of 2 **POLICY NO: RD 16**





MAXIMUM

- 1. MINIMUM DEPTH OF DITCH, FROM CROWN TO INVERT IS 0.75 m.
- 2. DITCHES TO HAVE A MINIMUM OF 100mm TOPSOIL AND SOD.
- ALL TRANSFORMERS AND HYDRANTS TO HAVE CULVERT ACCESS. MINIMUM 3.0 m LONG; 400 mm DIA., 1.6 mm THICK C.M.P.

SECTION	ASPHALT (A)	BOULEVARD (B)
RESIDENTIAL	₈ 3.35m	3.65m
INDUSTRIAL	3.65m	3.35 m

Report No. DS-2024-0042 Attachment 5 Page 4 of 5



CHKD. BY : MEB

THE TOWN OF GEORGINA

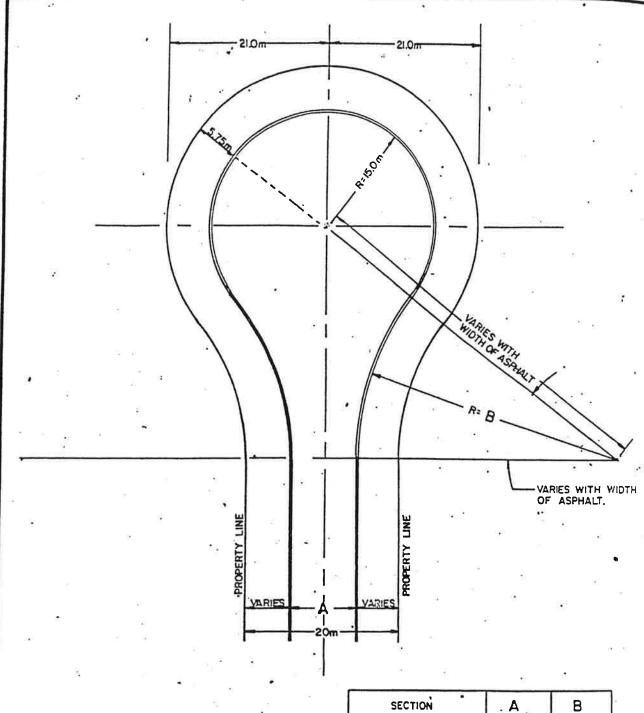
REGIONAL MUNICIPALITY OF YORK

TYPICAL RURAL CROSS-SECTION

DATE: FEB. 1992

DRAWN BY: MSC

R-2



NOTE:

- I, MINIMUM GUTTER GRADE 0.50%
- 2. GRADING AROUND CUL-DE-SAC SHALL BE DETAILED ON THE ENGINEERING DRAWINGS.

SECTION *	. A .	В
URBAN RESIDENTIAL	8.50 m	36.50m
RURAL RESIDENTIAL	6.70 m	15.0 m
URBAN INDUSTRIAL	10.0 m	40.0m
RURAL INDUSTRIAL	7.30 m	40.0m



TOWN OF GEORGINA

REGIONAL MUNICIPALITY OF YORK

Report No. DS-2024-0042 Attachment 5 Page 5 of 5 TYPICAL CUL-DE-SAC
TERMINATING 20m ROAD ALLOWANCE

DATE: MAR. 1992

SCALE: N.T.S

DRAWN BY: M.S.C CHKD. BY: MFR

R-3