Pioneer Cemeteries Management Plan

Appendix C Schematic Diagrams



166 The Queensway North, Georgina



13. Other Considerations

9. Naturalized Area

Confirm presence of graves and remove understorey vegetation where needed.

10. Mulch Area

Cut back understorey, confirm presence of graves and uncover if present.

Otherwise, mulch to naturalized strip.



Existing cedar hedgerow to be retained and receive seasonal edge pruning.

Conduct selective removals to provide clearance around graves if/when identified.

8. Decorative Landscaping

Decorative trees at road and node.

- 4. Intepretive / Seating Node
- 5. Pathway
- 2. Entrance Gateway

- 3. Delineation Fencing

Entry winged by three standard sections of decorative fencing on each side.

Maintenance entry (2.5m) required.

1. Parking

Create formal layby for parking, 3-4 vehicles, allow for 6m long and 3m wide per car.

10. Mulch Area

Full or partial removal of suckering lilacs and vegetation blocking access to monuments, 1m radius around monuments; keep larger trees where possible; when removing, sever trees at base and sod with soil, mow shoots that come up.

Mulch "islands" around informal paths between trees.

Opportunity for new feature trees.

Limit of mown area: Remove any woody vegetation and maintain as lawn

Property line

Limit of mulching: Remove understorey and mulch

Decorative Fencing

Page Wire Fencing



LEGEND

Woody vegetation removal, Xs denote some tree removal is necessary

272 Pefferlaw Road, Georgina



LEGEND

6. Interment Area

Area suitable for columbaria, as suggested by previous board.

3. Delineation Fencing

Maintain existing.

Maintain existing
maintenance gate (2.5m).

2. Entrance Gateway

5. Pathway

Create formal path from entry to node.

8. Decorative Landscaping

Create separation between active cemetery and Pioneer area, possibly with low hedging.

11. Mulch Area

Maintain hedgerow buffer but trim, limb and maintain so that monuments are unobscured.

1. Parking

Existing parking.

5. Pathway

Existing access drive, from maintenance gate, to be weeded and let naturalize.

11. Mulch Area

Clear understorey, confirm whether memorials present, then mulch from property line to behind existing memorials.

4. Interpretive /Seating Node

Wayfinding signage at node.

10. Lawn Area

Prune/limb woody vegetation that is encroaching on monuments, with ongoing management so mowers can maintain edge.

4. Interpretive / Seating Node

Cut back vegetation around memorial, allow for path between fence sections.

Decentralize seating around site.

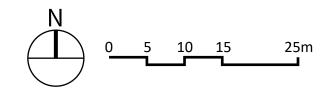
13. Other Considerations

Explore feasibility of uncovering buried monuments.

5. Pathway

Existing gateway in orange hatch.

Opportunity for wayfinding to Johnston's Cemetery.



Pinera

Property line Limit of mown area: Remove any woody vegetation and maintain as lawn Limit of mulching: Remove understorey and mulch Decorative Fencing Woody vegetation removal, Xs denote

some tree removal

is necessary



Johnston Cemetery

264 Pefferlaw Road, Georgina



8. Decorative Landscaping

Low-maintenance monoculture planting such as Daylillies, Hardy Geraniums or Hostas.



7. Signage -

Wayfinding signage for pedestrians and road users.

4. Interpretive / Seating Node

Benches inset into boulevard with information and map signage located in adjacent landscape bed.

8. Decorative Landscaping

No-mow fescue on slopes on street-facing side of cemetery.

12. Screen Feature

Screening outside of fence to block views of industrial / commercial activity. Tall ornamental grasses could be employed for this purpose, or other options such as a trellis or custom screening.

10. Lawn Area

Maintain turf, or replace with better-suited grass/fescue

2. Entrance Gateway

New entrance to provide a more accessible and safe point of entry.

Stairs will be required to access the site and should include handrails on each side.

Path to extend into site and terminate at first monument.

Given size and access limits, maintenance gate not required at this cemetery.

Limit of mown area: Remove any woody vegetation and maintain as lawn Limit of mulching: Remove understorey and mulch

Property line



LEGEND

Decorative Fencing



Page Wire Fencing



Woody vegetation removal, Xs denote some tree removal is necessary



Decorative, lowmaintenance landscaping



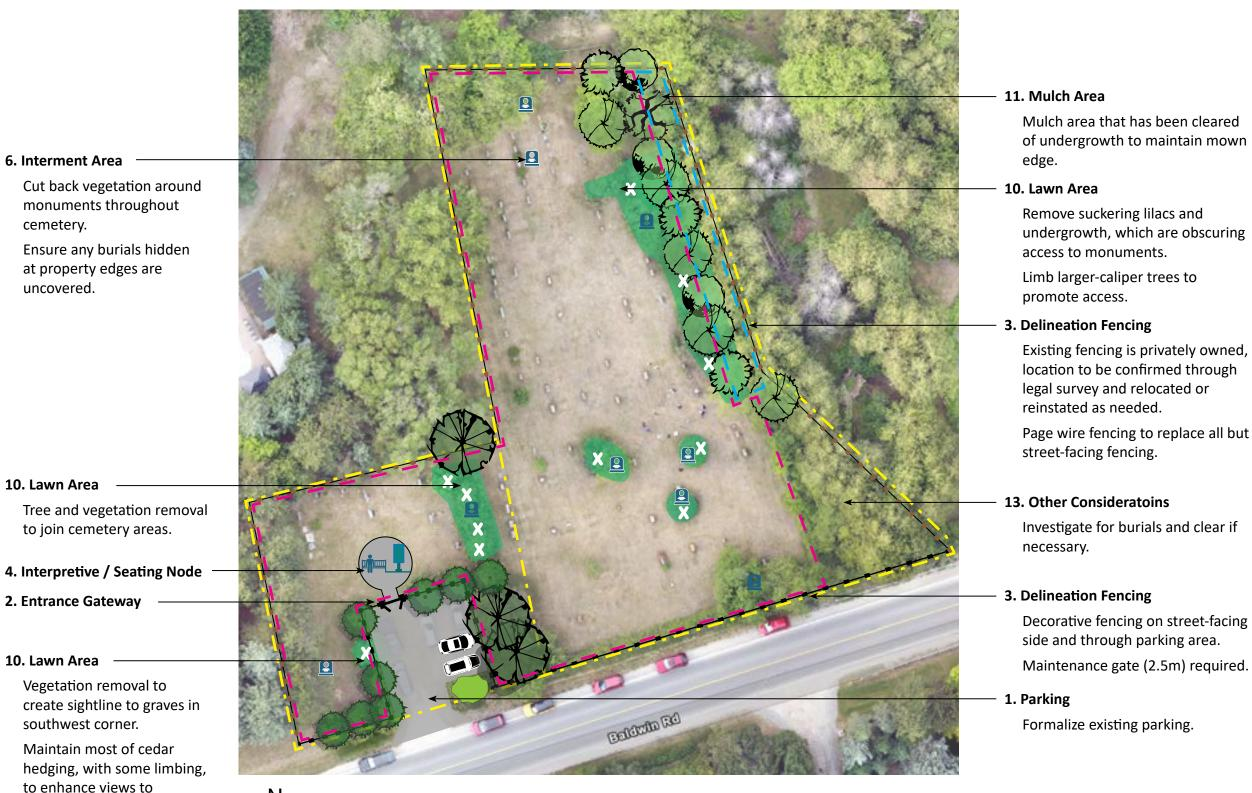
No-mow fescue

monuments.

160 Baldwin Road, Georgina



Property line



25m

Limit of mown area: Remove any woody vegetation and maintain as lawn

LEGEND

Limit of mulching: Remove understorey and mulch

Page Wire Fencing

Decorative Fencing

Page wire fencing to replace all but

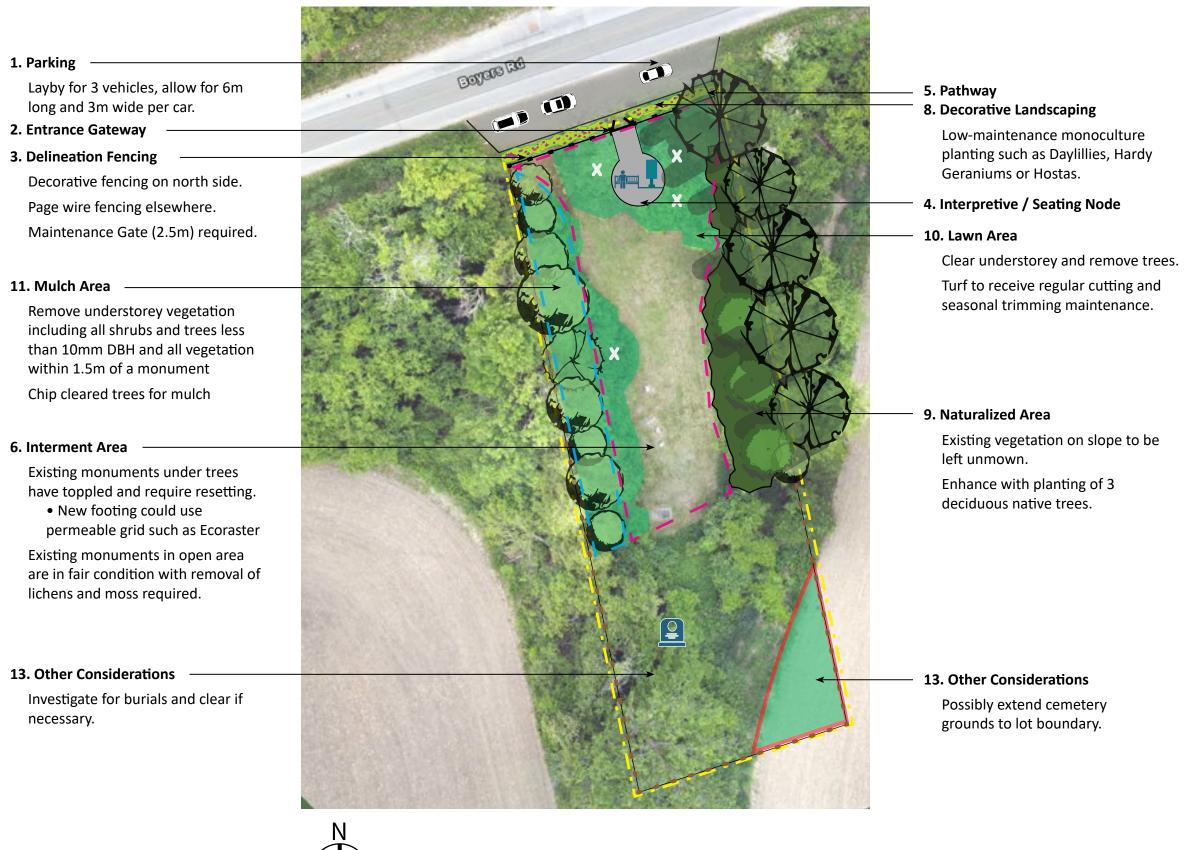


Sheppard Cemetery - Conceptual Diagram

Boyer Road, Between The Queensway North & Woodbine Avenue



LEGEND



Property line

Limit of mown area: Remove any woody vegetation and maintain as lawn

Limit of mulching: Remove understorey and mulch

Decorative Fencing

Woody vegetation removal, Xs denote some tree removal

Maintain as lawn if cemetery expanded to lot boundary

Decorative, low-

maintenance

landscaping

is necessary

